Dynamics-Aerosol-Chemistry-Cloud Interactions in West Africa (DACCIWA) – An Introduction

Peter Knippertz & the DACCIWA Team





KIT – University of the State of Baden-Wuerttemberg and National Research Center of the Helmholtz Association

www.kit.edu

Outline

• WHO is DACCIWA?

The 16 partners

• WHY DACCIWA?

Motivation and background

• WHAT is DACCIWA going to do?

Field campaign, modelling, data analysis, process understanding

• HOW is DACCIWA organised?

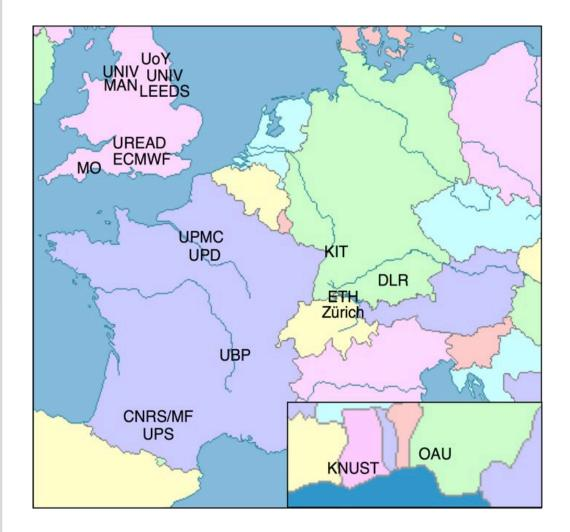
Governance, workpackages, collaborations, timeline







Who is DACCIWA?



GERMANY

- Karlsruher Institute für Technologie (KIT)
- Deutsches Zentrum für Luft- und Raumfahrt (DLR)

UNITED KINGDOM

- University of Leeds (UNIVLEEDS)
- University of York (UoY)
- The University of Reading (UREAD)
- The University of Manchester (UNIVMAN)
- Met Office (MO)
- European Centre for Medium-Range Weather Forecasts (ECMWF)

FRANCE

- Université Paul Sabatier (UPS)
- Université Pierre et Marie Curie (UPMC)
- Université Blaise Pascale (UBP)
- Université Paris Diderot (UPD)
- Centre National de Récherche Scientifique (CNRS) with Météo France (MF)

SWITZERLAND

 – Eidgenössische Technische Hochschule Zürich (ETH Zurich)

WEST AFRICA

- Kwame Nkrumah University of Science and Technology (KNUST)
- Obafemi Awolowo University (OAU)



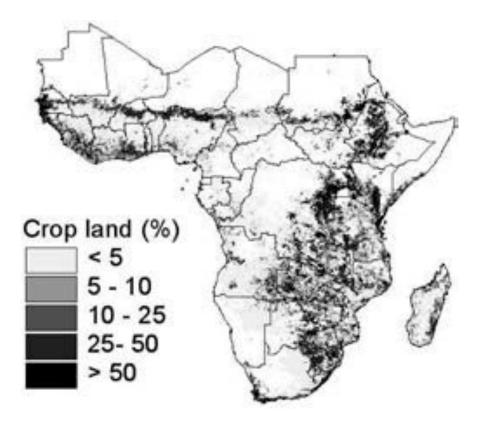


Why DACCIWA?

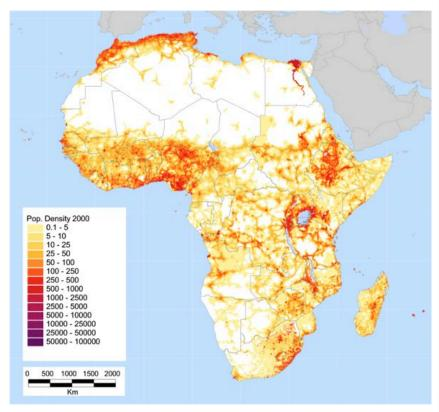




Why DACCIWA? Southern West Africa



Source: You, Wood, and Wood-Sichra (2009).

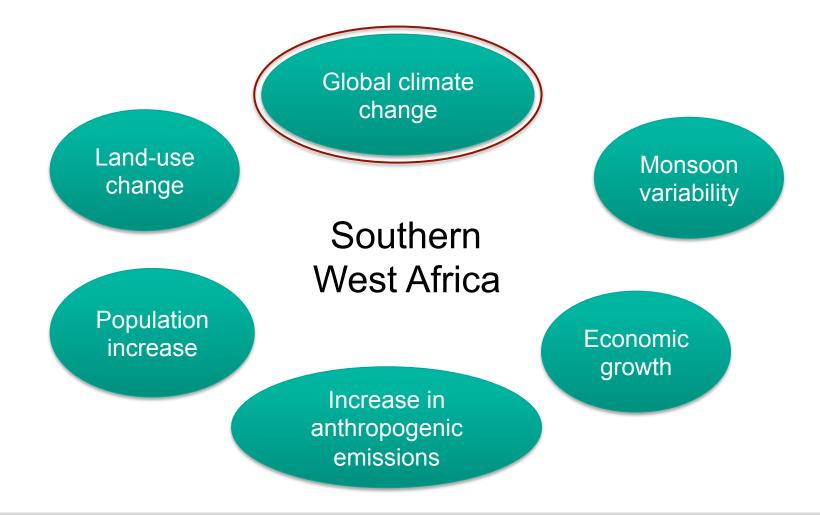






Why DACCIWA? Background and Motivation

West Africa is a region affected by multiple stresses on food, water and health







Why DACCIWA? Climate Change

Climate Extremes Begional Impact

Climate Extremes, Regional Impacts, and the Case for Resilience






7

THE WORLD BANK

June 2013

A Report for the World Bank by the Potsdam Institute for Climate Impact Research and Climate Analytics

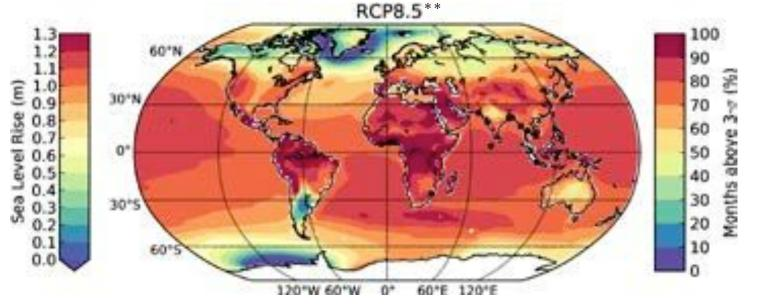




SEVENTH FRAME



Why DACCIWA? Change in Heat Waves



World Bank Report, 2013

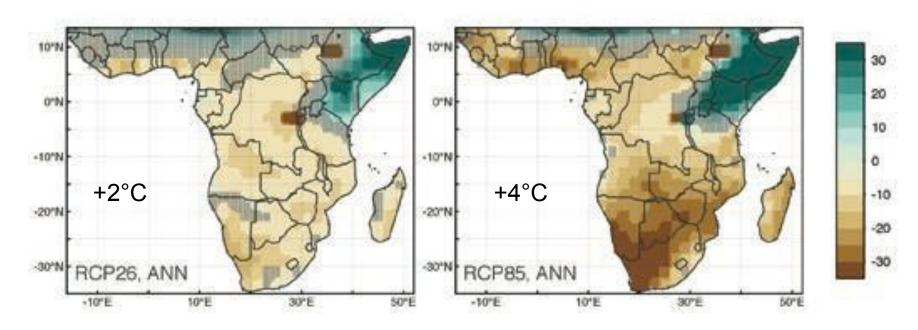
Large likelihood of unprecedented summer heat in 4° warmer world!

This is due to low natural variations in the deep tropics.





Why DACCIWA? Aridity Change



World Bank Report, 2013

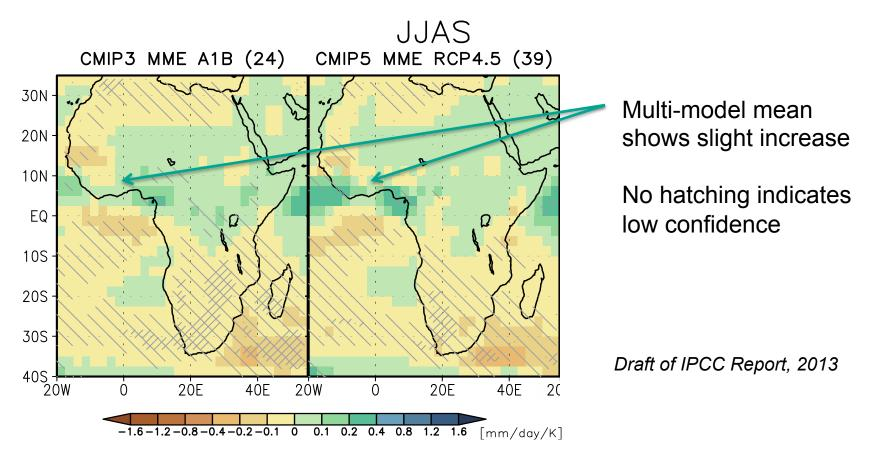
Risk of increased aridity, even in 2° warmer world!

- \rightarrow Yield reduction, shift of ecosystem boundaries (also due to CO₂)
- → Impacts on food security, poverty reduction, health, economic growth





Why DACCIWA? Precipitation Change



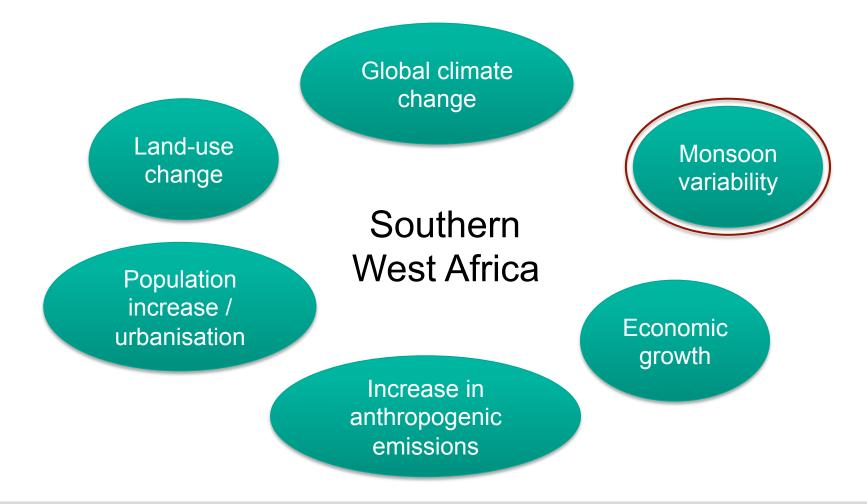
Models struggle to realistically reproduce the West African monsoon (WAM)





Why DACCIWA? Background and Motivation

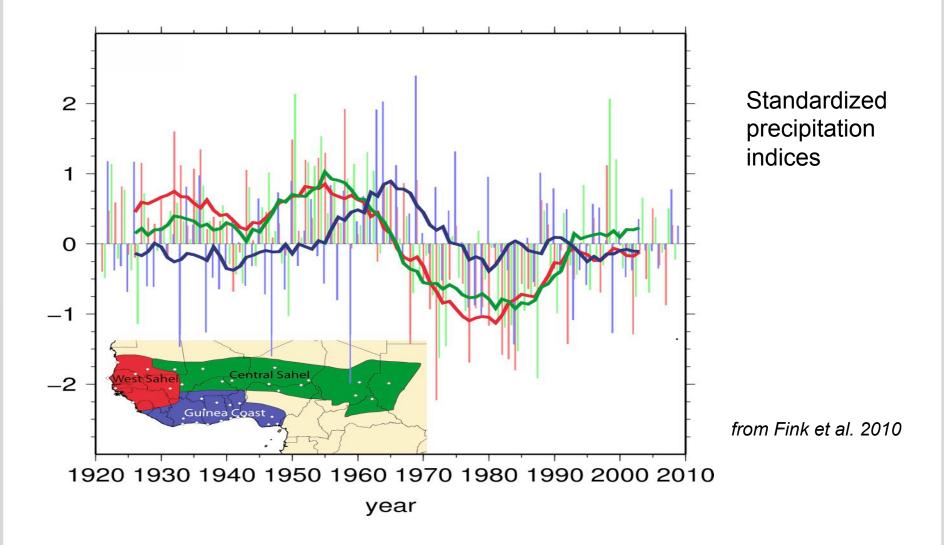
West Africa is a region affected by multiple stresses on food, water and health







Why DACCIWA? Large decadal variability

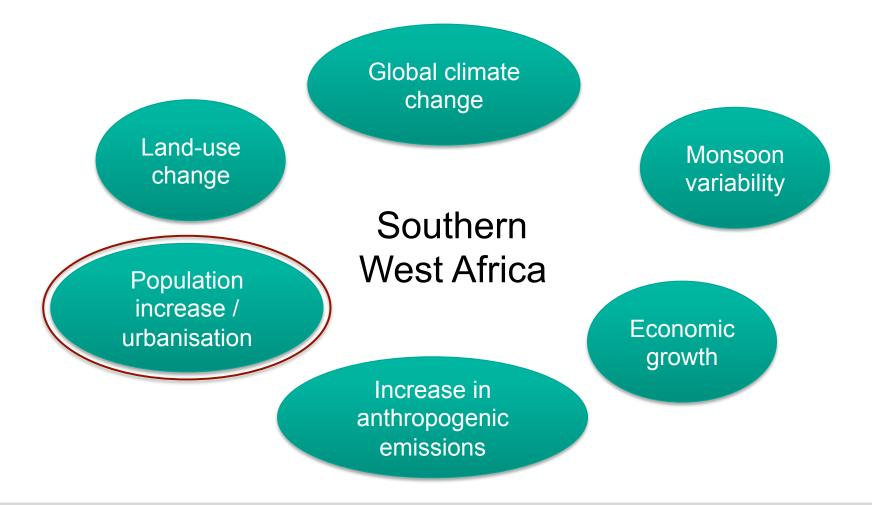






Why DACCIWA? Background and Motivation

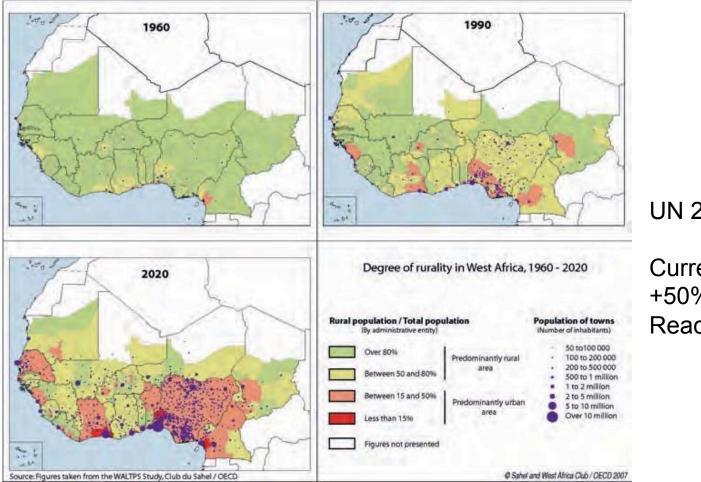
West Africa is a region affected by multiple stresses on food, water and health







Why DACCIWA? Population Increase & Urbanisation



UN 2011:

Current: 345M +50% in next 20 yrs Reach 743M in 2050

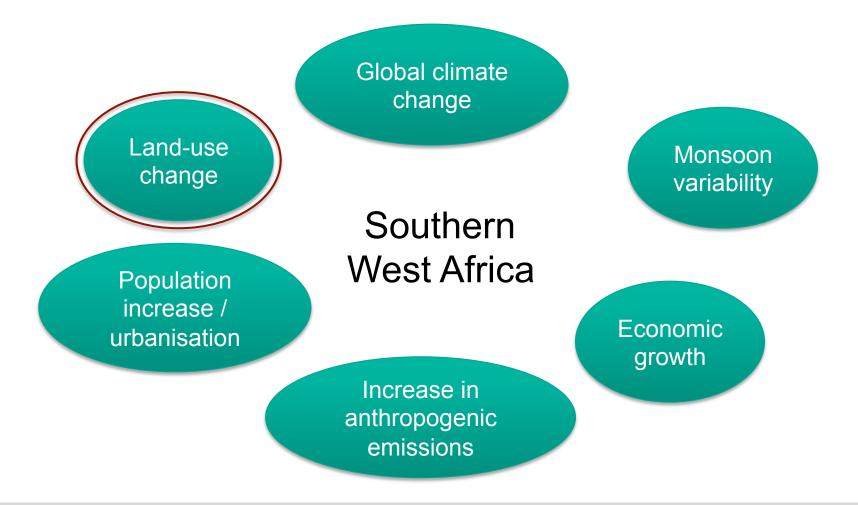
Fig. I-2.1.1: Change in the fraction of rural to total population and increase in number and size of cities: (a) 1960, (b) 1990, and (c) 2020 (Source: ECOWAS-SWAC/OECD 2006).





Why DACCIWA? Background and Motivation

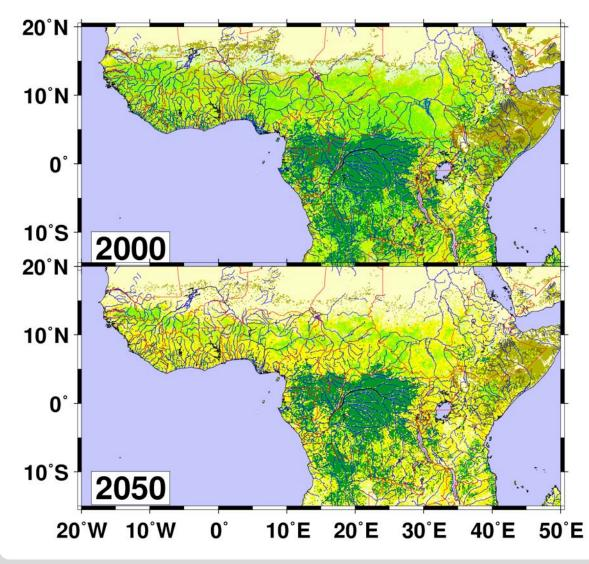
West Africa is a region affected by multiple stresses on food, water and health







Land-use Changes in Sub-Saharan Africa



- Substantial loss of biomass and biodiversity
- Shrinking forests along with expanding croplands, especially in the savannah regions of West Africa

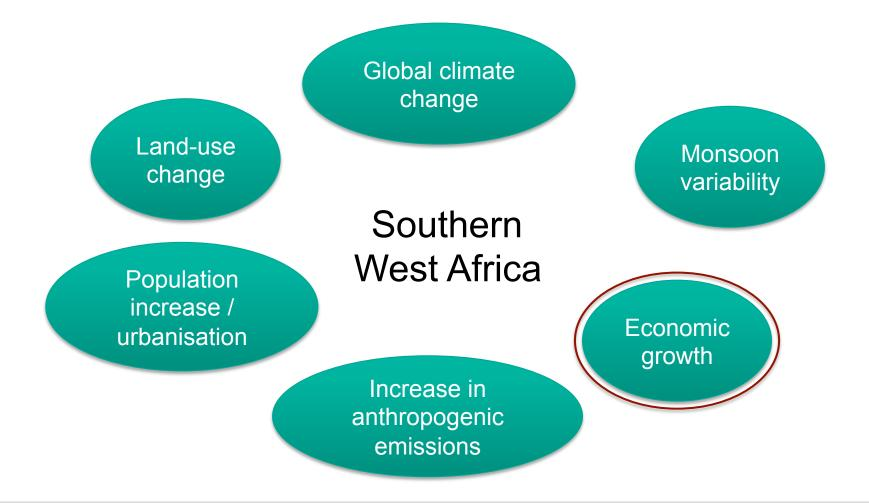
Source: Born, IMPETUS





Why DACCIWA? Background and Motivation

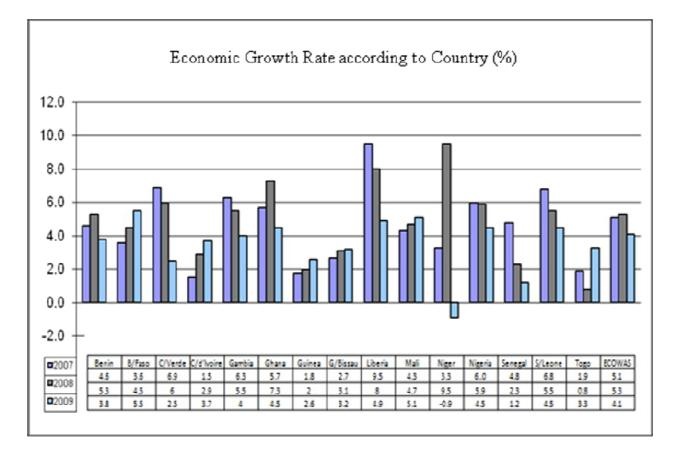
West Africa is a region affected by multiple stresses on food, water and health







Why DACCIWA? Economic Growth



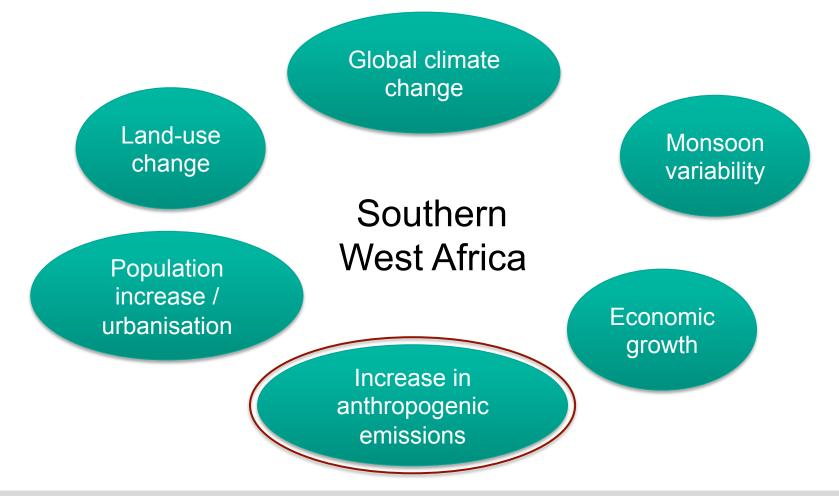
UN Economic Commission for Africa, 2010





Why DACCIWA? Background and Motivation

West Africa is a region affected by multiple stresses on food, water and health







Why DACCIWA? Air pollution

- increased emissions
- outdated technology
- intense photochemistry
- source mixing
- → Respiratory deseases
 → Increased cancer burden



Traffic and Domestic fire emissions: Assamoi and Liousse 2010, Liousse et al., 2013 Savanna fires: Liousse et al. 2010 Dust: Marticoréna et al.





Why DACCIWA? Increase in road traffic

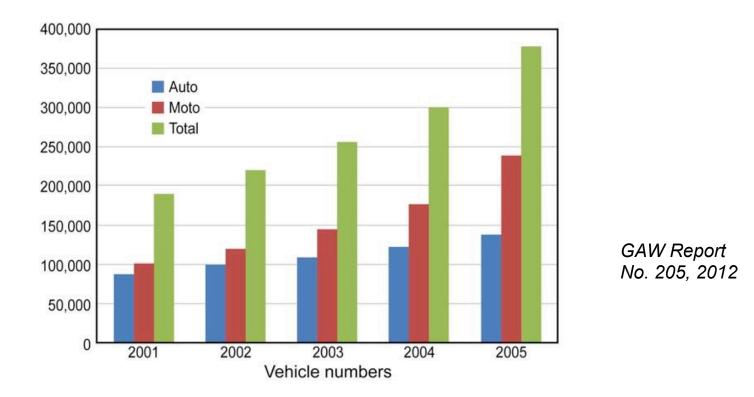
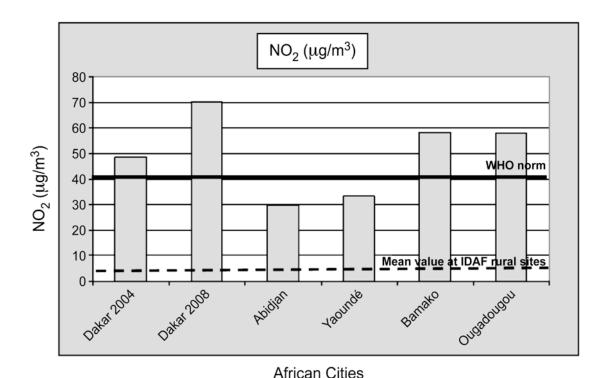


Figure 4 - Evolution of the number and composition of the pool motor vehicles in Burkina Faso





Why DACCIWA? Increase in emissions



GAW Report No. 205, 2012

Figure 5 - NO₂ measurements in African capitals [*Liousse and Galy-Lacaux*, 2010]. (Also shown in Chapter 7 as Figure 15)

Pollutants have tripled from 1950–2000 and are expected to triple again by 2030 (Lamarque et al. 2010, Liousse et al. 2013)





Why DACCIWA? Secondary aerosol formation

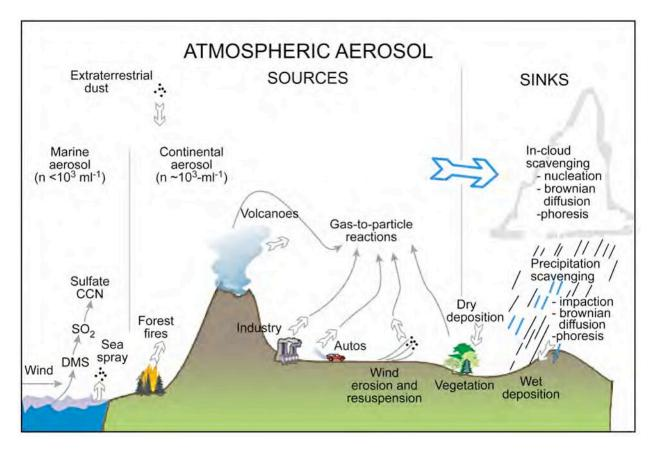


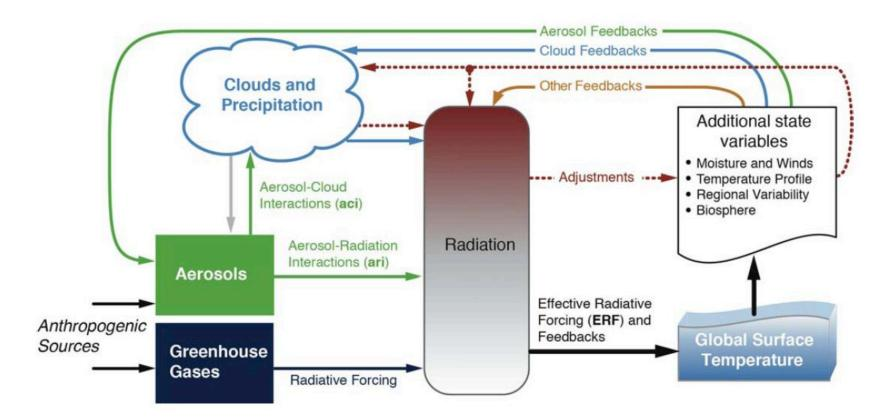
Figure 5 - Sources of atmospheric aerosol [http://www.ems.psu.edu/~Ino/Meteo437/Figures437.html]








Why DACCIWA? Aerosols, clouds & radiation



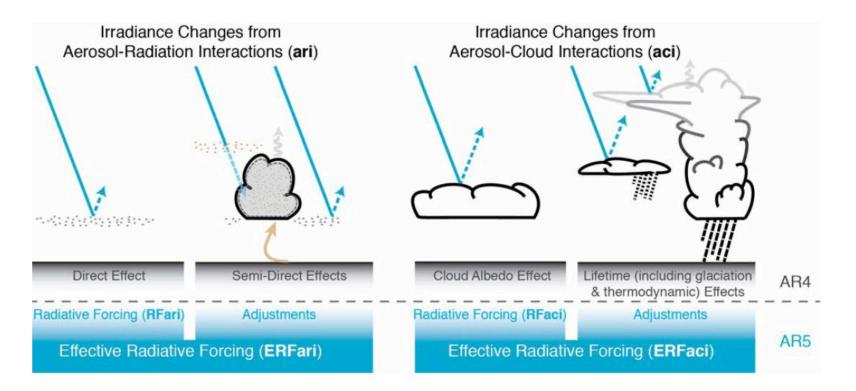
IPCC draft, 2013







Why DACCIWA? Aerosols, clouds & radiation



Solar radiation Terrestial radiation Surface-cloud couplings important for rapid-adjustments

IPCC draft, 2013





How well do we monitor this?

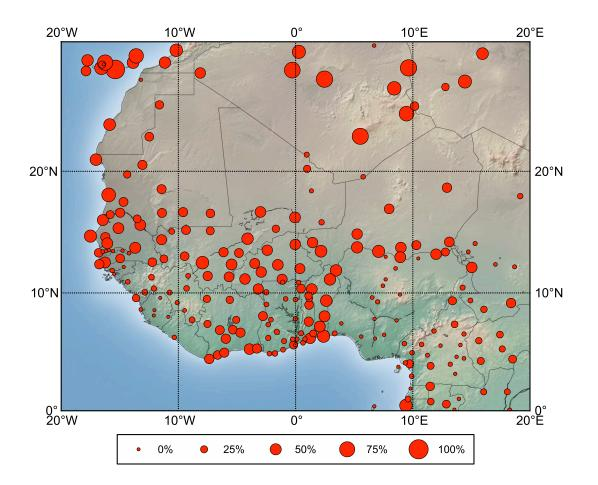
How well can we model this?

How well do we understand the mechanisms?





Why DACCIWA? Observational network



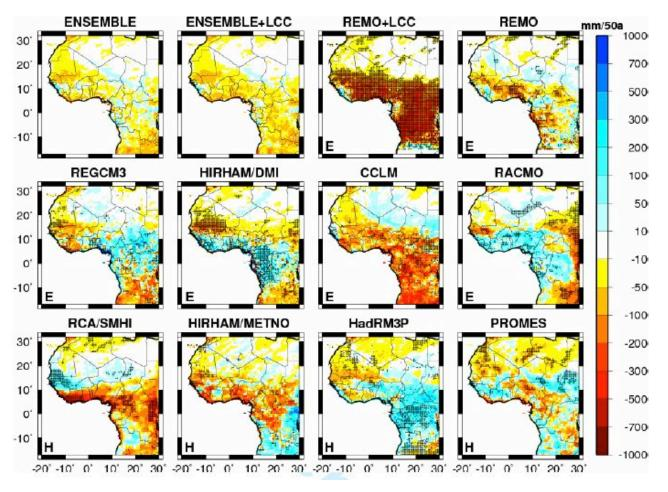
Networks that go beyond standard meteorological parameters are very sparse!





Why DACCIWA? Predicting the WAM

Precipitation trends from 2000 to 2050

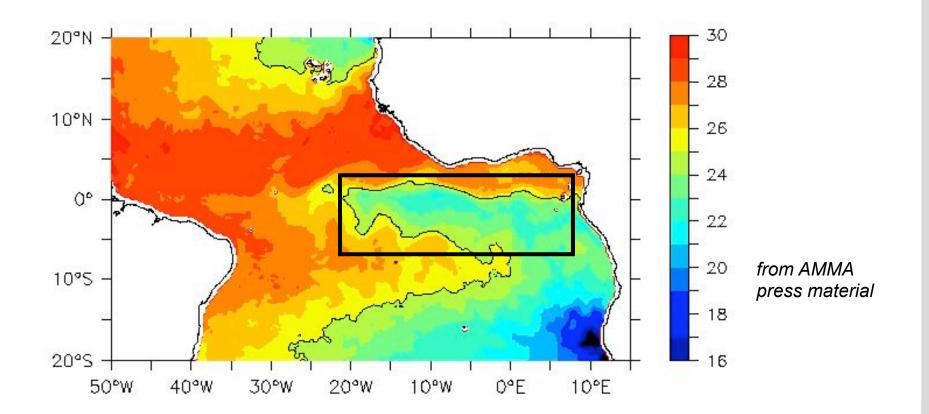


Source: Paeth et al. 2011





Main players of the WAM: the equatorial cold tongue

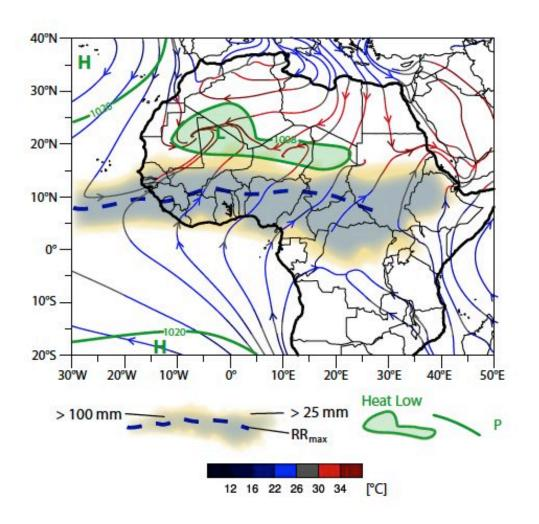


New FP7 consortium PREFACE!





Main players of the WAM: the Saharan heat low



Focus of recent project FENNEC

Source: Fink et al., 2014, adapted





Main players of the WAM: Sahelian convection



Focus of AMMA programme

from Guichard/ Kergoat (AMMA)

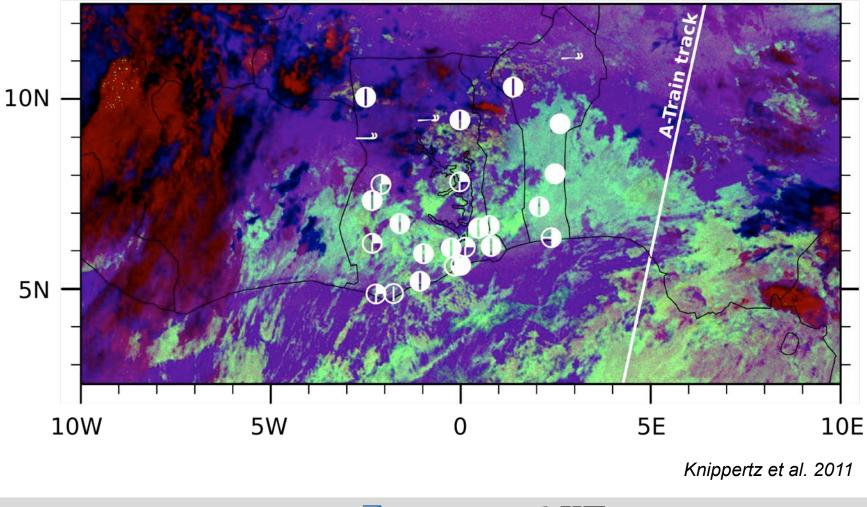






A new player? Monsoonal stratus

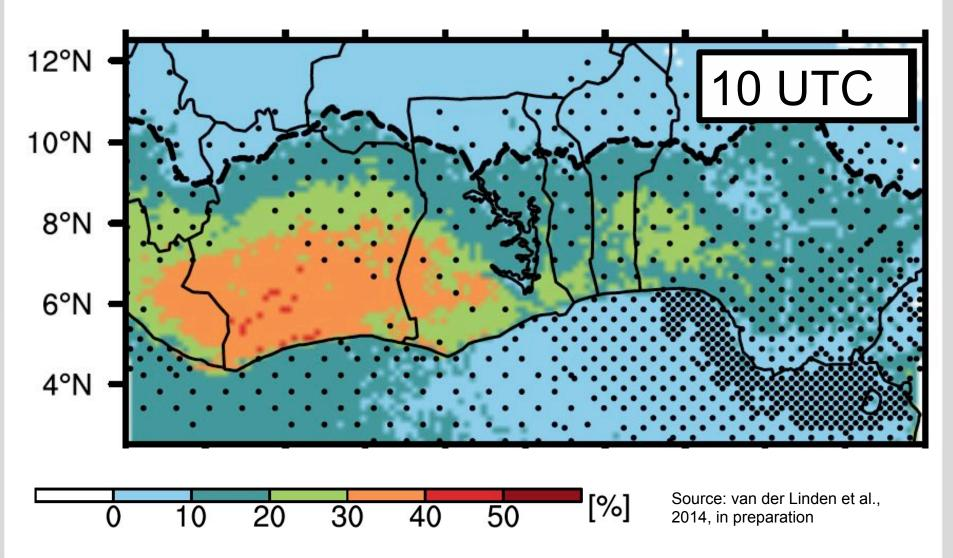
Meteosat RGB composite & SYNOP low-cloud cover 20 Aug. 2006







Stratus Occurrence Frequency

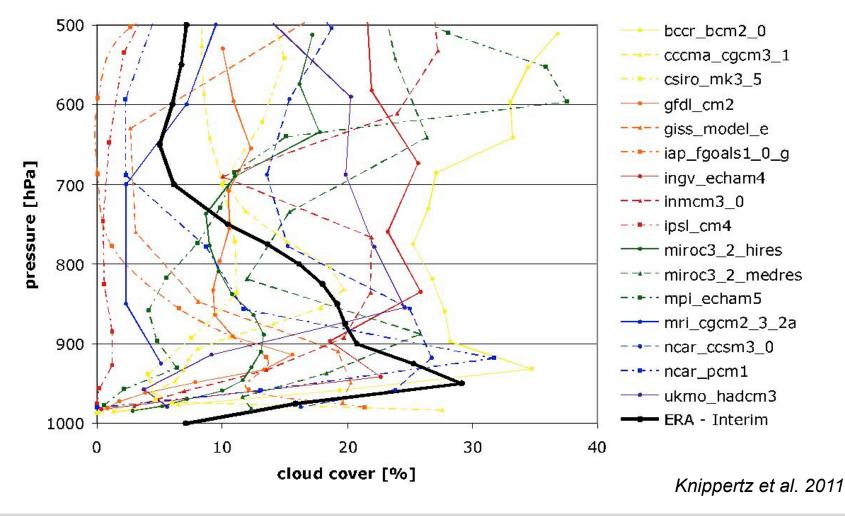






Difficulties to simulate low-level clouds in WAM

Mean summer (JAS) vertical profile of cloud cover IPCC models







What is DACCIWA going to do?

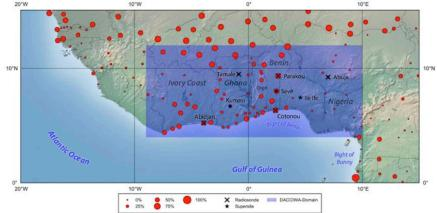




DACCIWA Focal Points

Concentrate on:

- southern West Africa (SWA; large increase in population and emissions)
- summertime (monsoon season, stratus and warm-rain showers)
- ➔ ideal natural laboratory



- impacts on human health in cities directly affected by pollution increase
- impacts on ozone concentrations downwind, which affect health of rural population, agricultural productivity and ecosystem health
- impacts on aerosol generation and associated modification of regional weather and climate (clouds, precipitation, radiation, monsoon circulation)





DACCIWA Objectives in brief

- 1) Quantify atmospheric composition
- 2) Assess impact on human and ecosystem health and agricultural productivity
- 3) Quantify coupling between aerosols and cloud and raindrops
- 4) Identify controls on low-level stratiform clouds
- 5) Identify controls on precipitation
- 6) Quantify impacts on radiation and energy budgets
- 7) Evaluate and improve models and satellite retrievals
- 8) Analyse effect on West African monsoon circulation and water budget
- 9) Assess socio-economic implications of future changes
- 10)Effectively disseminate research findings and data

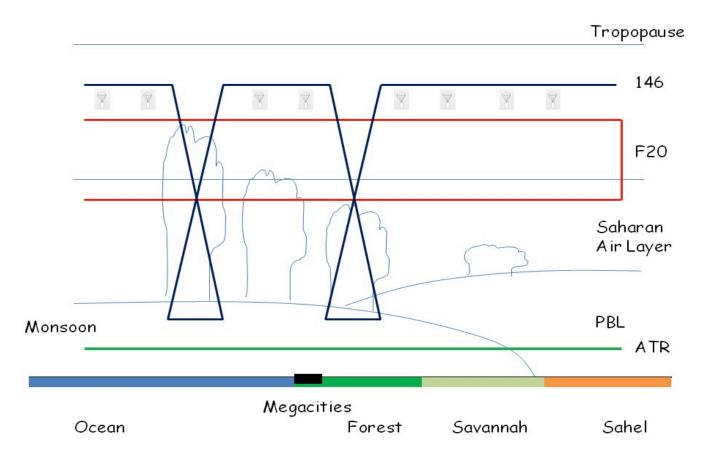
















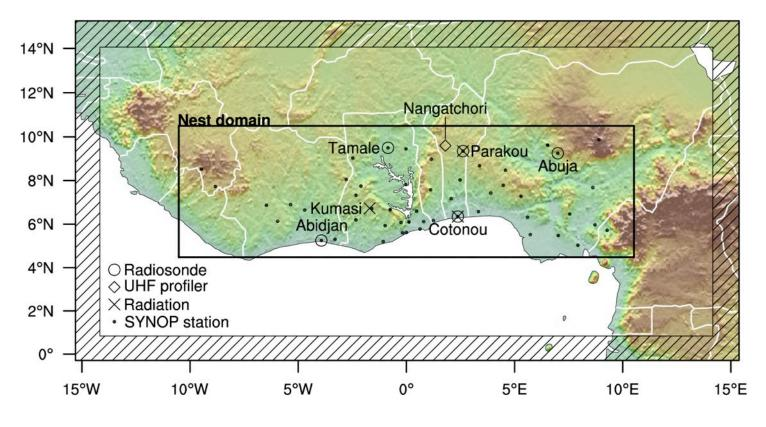


Supersite Kumasi (Ghana) Supersite Savé (Benin) Obafemi Awolowo University









after Schuster et al. 2013

Re-activation of AMMA radiosonde stations at the Guinea Coast






Long-term monitoring: air pollution and health data



Abidjan (Côte d'Ivoire) with local partners Cotonou (Benin) with local partners



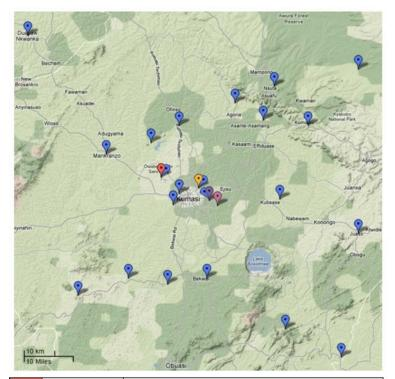








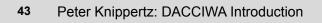
Long-term monitoring of precipitation around Kumasi



Owabi	- AWS and rain gauge from KNUST
	- rain gauge form GMET
Airport Kumasi	- AWS from GMET
	- manned SYNOP station,
~	- high-precession rain gauge from KNUST
Agromet	 AWS and high-precession rain gauge from KNUST rain gauge from GMET
 Emena-Hospital	- high-precession rain gauge from KNUST
various	- rain gauges from GMET



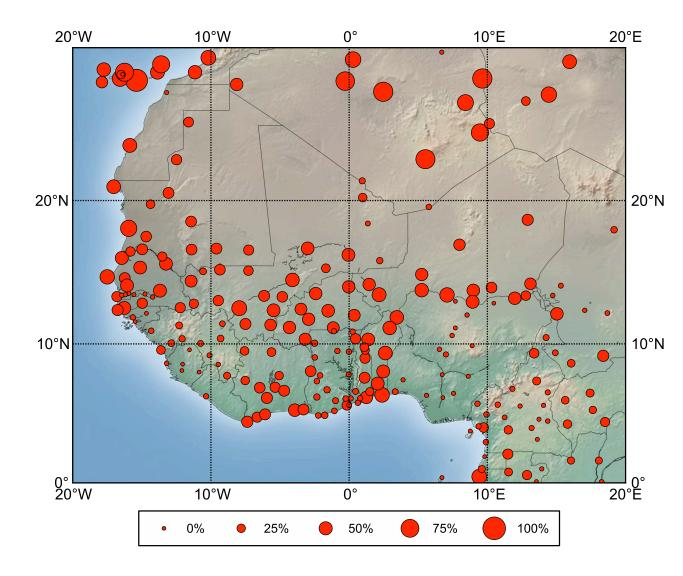
Agromet (KNUST Campus)







Long-term monitoring: data digitisation



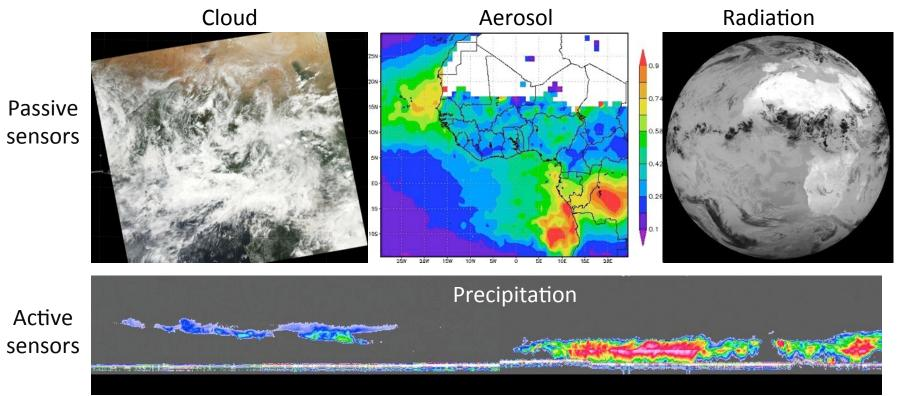
Collaboration with West African weather services:

- Nigeria
- Benin
- Ghana
- Côte d'Ivoire





Long-term monitoring: satellite data



courtesy of NASA

- → Data from various sources will be combined to DACCIWA climatology!
- DACCIWA field campaign data will be used to evaluate recently launched and future satellite retrievals (e.g., NPP, Megha-Tropiques, GPM)





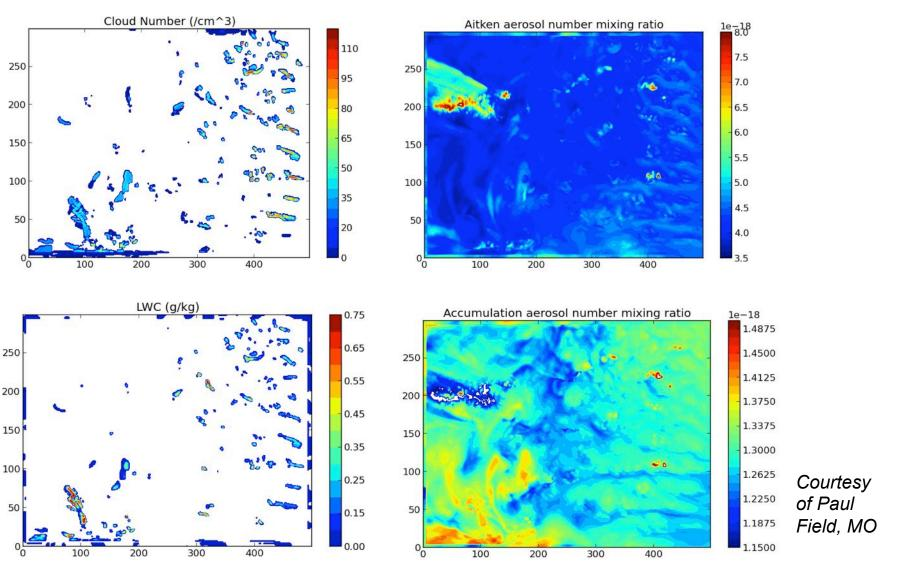
DACCIWA Modelling – Overview

Model	Run by	Run in	Period	Grid-spacing	Meteorology	Chemistry+aerosol species
RESEARCH MODELS	-					
						Just meteorology (may be possible to add
NCAR LES	UPS	WP1	IOP	10 m to 100m	Idealised	chemistry)
UKMO LES	UNIVLEEDS	WP1	IOP	10m to 500m	Idealised	Just meteorology + idealised tracers
						aerosol and gas-phase
RegCM4	UPS	WP2	Extended	1-50km	Regional	chemistry/exposure/doses/imapcts
						UKCA chemistry + multi-moment bulk aerosol ,
						many runs may be online aerosol with offline
UM-UKCA	UNIVLEEDS	WP4	IOP	100m to 40km	Online, nested	chemistry
						Chemistry+aerosol, gases and aerosols fully
COSMO-ART/M7	KIT, ETHZ	WP4 & 3	IOP		Online,nested	interactive with radiationa nd cloud pshyics
				regional (10-		Gas-phase and aerosols (bins resolved, anthro.,
Chimere	UPMC	WP3+4	Extended	50km)	Regional with WRF	bio, dust, fires)
Bin-LES	UNIVLEEDS	WP4	IOP cases	10 m to 500m	Idealised	Bin resolved aerosol + clouds
			IOP cases and			
Radiative transfer model	UREAD	WP5	Extended	200 m to 40 km	1D and 3D	meteorology +aerosol + cloud
Meso-NH	UPS	WP3 + 6	IOP cases	100 m to 1km	Online, nested	Chemistry + idealised tracers
					regional, self-nested,	
			IOP cases +		forced with ECMWF	
WRF	КІТ	WP6	summer 2015	3 km	analysis	N/A
UM	UNIVLEEDS	WP7	Extended	regional+global	Global+nested	UKCA or none
ECMWF - MACC	ECMWF	WP7	Extended	global	global	Aerosol and recative gases
ECHAM	ETHZ	WP7	Extended	global	global	
Geos-Chem	UoY	WP3	IOP+extended		Global+regional	Offline, nested chem+Aerosol
FORECAST MODELS						
UM	МО				Global + nested?	Dust
ECMWF-MACC	ECMWF				Global	Aerosol and reactive gases





DACCIWA Modelling – High-resolution on large domains



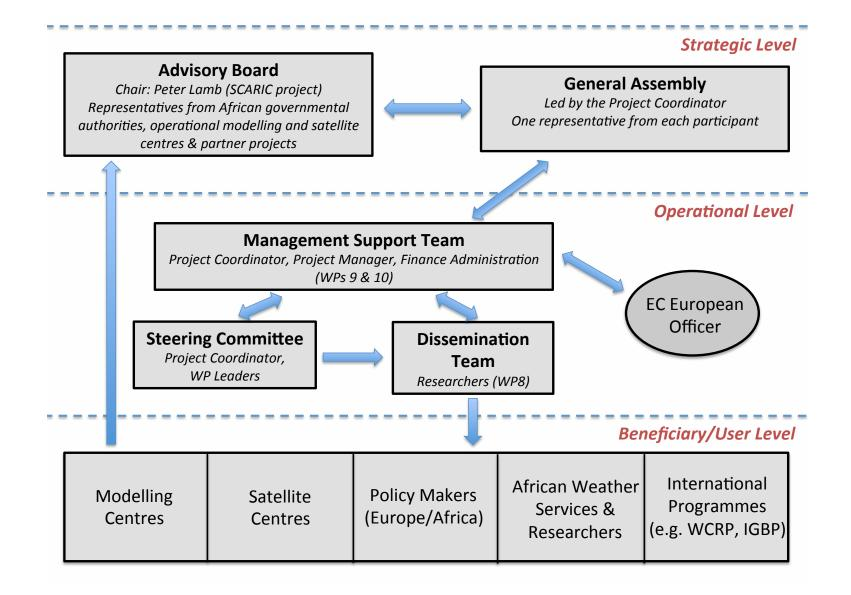




How is DACCIWA organised?



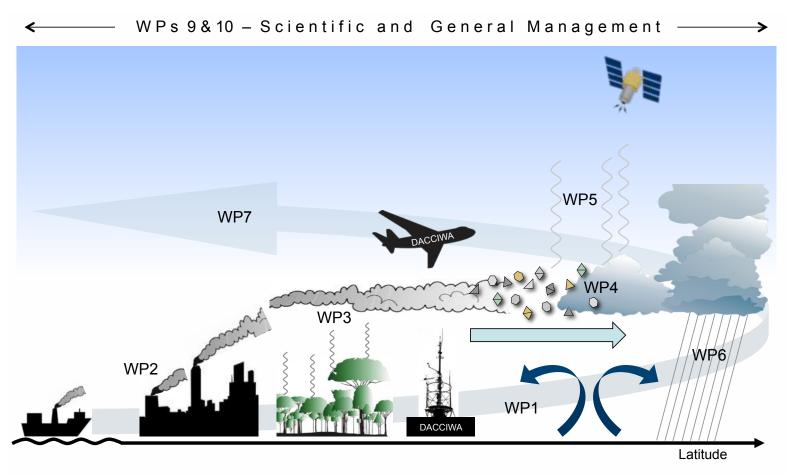








The DACCIWA Workpackages



WP8 - Dissemination, Knowledge Transfer and Data Management





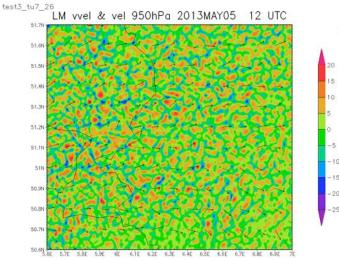
WP1: Boundary Layer Dynamics

Leader: Norbert Kalthoff (KIT) Participants: KIT, UNIVLEEDS, UPS, OAU, KNUST

Main Tasks and Deliverables

- Plan, install and operate ground sites
- Postprocess data
- Large-Eddy simulations
- Model evaluation
- Conceptual model development











Institute for Meteorology and Climate Research Troposphere Research Department

WP2: Air Pollution and Health

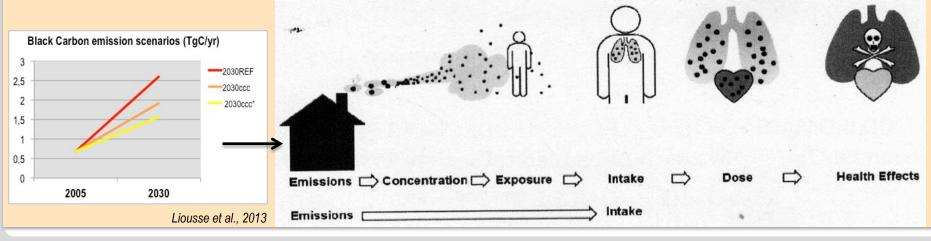
Leader: Cathy Liousse (UPS)

Participants: UPS, UoY, UPMC, UPD

+ University Houphouët Boigny, Abidjan, University of Cotonou

Main Tasks and Deliverables

- Emission inventories and scenarios (traffic, domestic ...)
- Air pollution and health modelling
- Long-term measurements
- Census of respiratory diseases (epidemiology)
- Toxicological effect of combustion aerosol
- Inflammation risk maps







Institute for Meteorology and Climate Research Troposphere Research Department

WP3: Atmospheric Chemistry

Leader: Celine Mari (UPS) Participants: UPS, UoY, ECMWF, KIT, ETHZ, UPMC, UNIVMAN

Main Tasks and Deliverables

- Plan, install and operate field campaign
- Multi-scale modelling (LES-global)
- Modell assessment and validation
- Synthesis of field measurements
- Impacts on radiation
- Impacts on public health and ecosystems
- Future scenarios

Focus on short-lived pollutants: ozone and aerosols Contrast emissions (anthropogenic, biogenic, biomass burning, ship plume, ...)



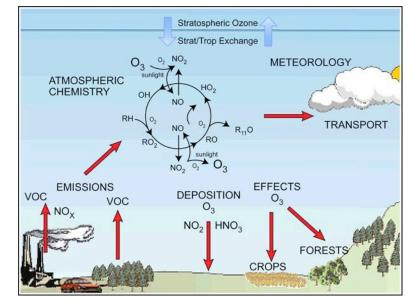


Figure 4 - Physical and chemical processes affecting tropospheric ozone [http://www.globalchange.umich.edu/gctext/lnquiries/lnquiries_by_Unit/Unit_9.htm]





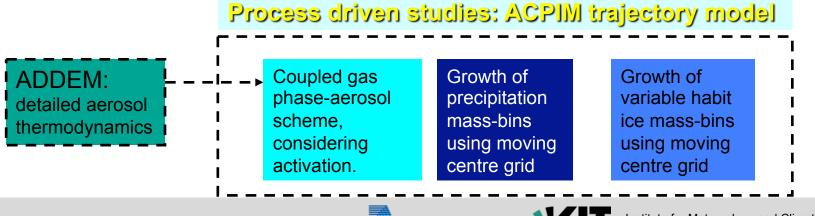
WP4: Cloud-Aerosol Interactions

Leader: Hugh Coe (UNIVMAN) Participants: UNIVMAN, UNIVLEEDS, KIT, DLR, UPMC, UBP, MO, ECMWF, ETHZ, CNRS

Main Tasks and Deliverables

- Plan, install and operate field campaign
- Evaluate existing models
- Synthesis of field measurements
- Process model studies
- Regional modelling







54







WP5: Radiative Processes

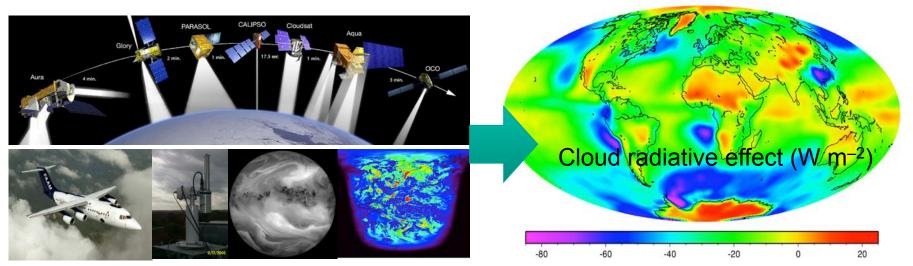
Leader: Christine Chiu (UREAD) Participants: UREAD, ECMWF, MO

Main Tasks and Deliverables

- Multi-satellite climatology
- Retrievals from field campaign data
- Evaluate current and future satellite products
- Aerosol and cloud radiative effects
- Model evaluation



courtesy of NASA



Better estimates of aerosol and cloud radiative effects from combined DACCIWA and satellite obs.





WP6: Precipitation Processes

Leader: Andreas Fink (KIT) Participants: KIT, UNIVLEEDS, UPS, KNUST, OAU, UNIVMAN

Main Tasks and Deliverables

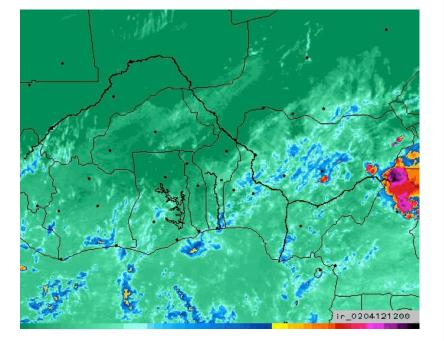
- Radiosonde campaign
- Rainfall types
- Role of land-sea breeze
- Monsoon-season climatology
- Case studies
- Model assessment of warm rain
- Evaluation of satellite rainfall products

Interaction between westward propagating Mesoscale Convective Systems (MCS), land-sea breeze and polluted coastal air not well understood









Source: SAFNWC/van der Linden/Fink

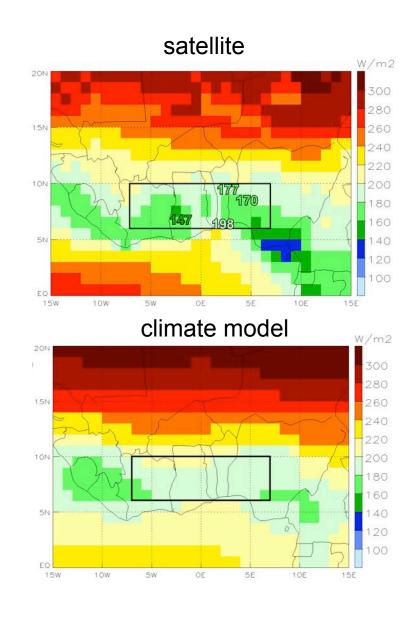
WP7: Monsoon Processes

Leader: Peter Knippertz (KIT) Participants: KIT, ECMWF, ETHZ, KNUST, OAU, MO

Main Tasks and Deliverables

- Digitisation of station data
- Forecasts for field campaign
- Forecast evaluation
- Model evaluation
- Sensitivity experiments
- Scenario simluations

Mean summer (JJA) solar irradiance from satellite and ground stations (top) and CMIP3 models (bottom) (from Knippertz et al. 2011)





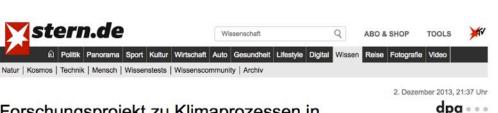


WP8: Dissemination, Knowledge Transfer & Data Management

Leader: Mat Evans (UoY) Participants: UoY, KIT & all others

Main Tasks and Deliverables

- Website, newsletter, content
- Media communication, press releases
- Overview article
- Special sessions
- Special issue
- Stakeholder database
- Policy briefs
- Workshops
- Education
- Technical reports



Forschungsprojekt zu Klimaprozessen in Westafrika



Twittern 0	Empfehlen	0	Teilen	8+1 <	0	🖾 Versenden	¥¥¥¥¥ 0 Bewertunger
------------	-----------	---	--------	-------	---	-------------	---------------------

K arlsruhe - Abgase von veralteten Autos in den Millionenstädten Lagos oder Abidjan verändern das Klima in Westafrika - mit möglichen Folgen auch für unser Wetter.

Wie solche von Menschen verursachten Emissionen mit natürlichen Prozessen zusammenwirken und die Wolkenbildung beeinflussen, will ein EU-Forschungsprojekt herausfinden. Dafür wurden jetzt 8,75 Millionen Euro bewilligt, wie das Karlsruher Institut für Technologie (KIT) mitteilte.

"Wir haben nun das Geld, wir fangen jetzt an zu forschen und hoffen, dass wir den Menschen in Westafrika in naher Zukunft relevante Forschungsergebnisse geben können", sagte der Klimaforscher Peter Knippertz. Im Blickpunkt der Forscher stehen Aerosole, also ein Gemisch von Gasen und festen oder flüssigen Schwebeteilchen. Diese beeinflussen die Wolkenbildung. "Wir vermuten, dass sich eine verstärkte Wolkenbildung auf das gesamte Monsunsystem auswirkt", erklärte Knippertz. "Diese Zusammenhänge sind für Westafrika bisher kaum erforscht."





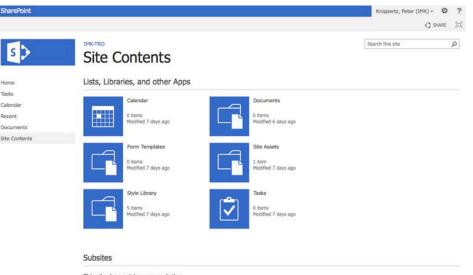


WP9: Scientific Management WP10: General Management

Leader: Peter Knippertz (KIT) Project Manager: Roswitha Marioth (KIT)

Main Tasks and Deliverables

- Activity management
- Exchange with scientific partners
- Meeting organsisation
- Internal communication (Share point)
- Financial management
- Legal management
- Reporting
- Gender equality



This site does not have any subsites.







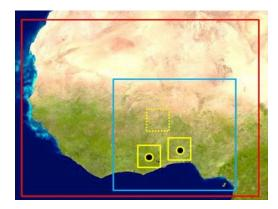
DACCIWA Technical Coordinators

Purpose

- Facilitate the flow of information and interactions between WPs
- Coordinate logistical, technical and data-management requirements

Areas

- Supersite Ghana: *Barbara Brooks (UNIVLEEDS)*
- Supersite Benin: Fabienne Lohou (UPS)
- Aircraft campaign: Cyrille Flamant (UPMC)
- Satellite data: Richard Allan (UREAD)
- Modelling: John Marsham (UNIVLEEDS)







DACCIWA Advisory Board

Related international programs

- Peter Lamb (designated chair) Sahel Cloud-Aerosol-Radiation Interaction Campaign (SCARIC)
- Serge Janicot African Monsoon Multiscale Analysis (AMMA)
- Ulrike Lohmann (BACCHUS)
- Markus Rex (StratoClim)

Policy

- Georges Kouadio Ministry of Environment, Health and Sustainable Development (Ivory Coast)
- TBD

Satellite

- Christina Hsu Suomi-NPP
- Walt Petersen Global Precipitation Measurement (GPM)

Modelling

- Leo Donner Geophysical Fluid Dynamics Laboratory (GFDL)
- Sarah Jones German Weather Service (DWD) (?)





Other International Collaborators

European collaborators

- West African Science Service Center on Climate Change and Adapted Land Use (WASCAL)
- African Climate Exchange (AfClix)
- Institut de recherche pour le développement (IRD)

African collaborators

- Direction de la Météorologie Nationale (Cote d'Ivoire)
- Ghana Meteorological Agency (Ghana)
- Direction Nationale de la Météorologie (Benin)
- Nigerian Meteorological Agency (Nigeria)
- AMMANET
- Université d'Abomey-Calavi (Benin)
- Pasteur Institute (Ivory Coast)
- Centre Suisse de Recherches Scientifiques en Côte d'Ivoire (CSRS)
- Ministry of Higher Education and Scientific Research (Ivory Coast)





Other International Collaborators

Remote Sensing

- Satellite Application Facility on Climate Monitoring (CM-SAF)
- University of Wisconsin (CloudSat group)
- Baseline Surface Radiation Network (BSRN)
- NASA Langley (CALIPSO group)

Modelling

- National Center for Atmospheric Research (NCAR)
- Pacific Northwest National Laboratory (PNNL)
- NASA Goddard Institute for Space Science (GISS)











University of **Reading**















ETH

Eidgenössische Technische Hochschule Zürich Swiss Federal Institute of Technology Zurich

UPMC PARISUNIVERSI







université PARIS DIDEROT





